

Honeylocust Drive ECRT Connection Project

Ordering Preparation of Plans and Specifications October 20, 2020

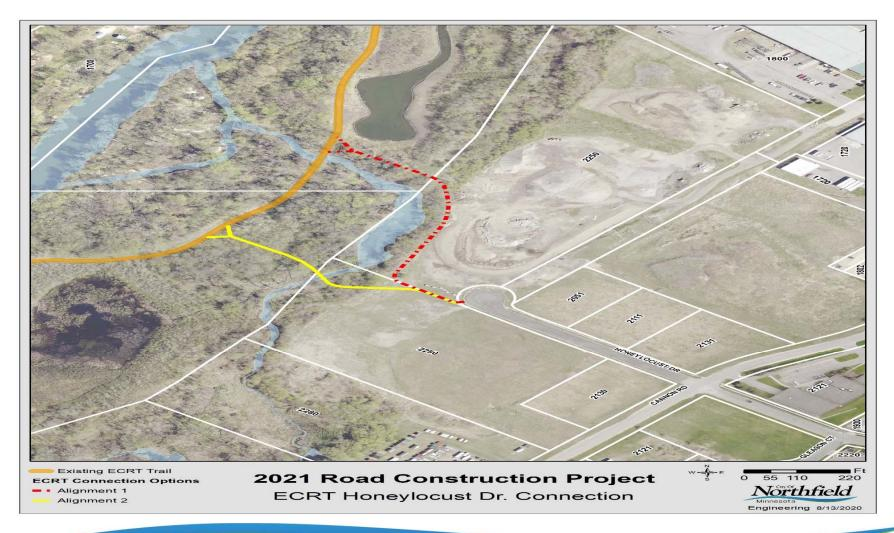


Presentation Outline

- Project Scope/Location
- Proposed Trail Connection
 - Alignment #1
 - Alignment #2
- Project Costs/Funding
- Project Process
- Questions/Comments



Project Scope/Location ECRT Trail Connection





Alignment #1 – Staff Recommendation

- Permanent Easement Acquisition
 - 0.31 Acres
- Temporary Easement Acquisition
 - 0.42 Acres
- Wetland Mitigation
 - **\$9,900**

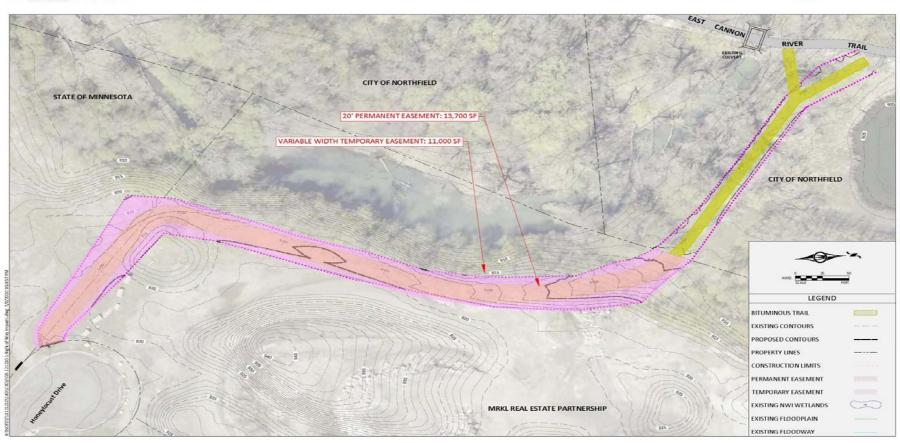




ECRT Connection Northfield, MN

Alignment 1 - Right-of-Way Impacts







Alignment #2

- Permanent Easement Acquisition
 - 0.16 Acres
- Temporary Easement Acquisition
 - 0.14 Acres
- Wetland Mitigation
 - **\$12,600**
- Box Culvert Installation

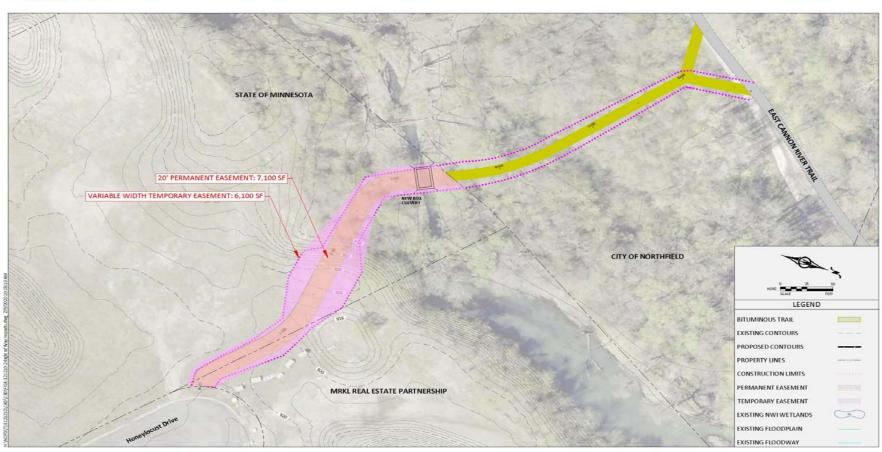




ECRT Connection
Northfield, MN

Alignment 2 - Right-of-Way Impacts







Honeylocust Drive Trail Connection Wetland Mitigation

Option #1 (No Floodway Increase) – Staff Recommended Option

- Construct trail at an elevation at or below the existing grade to ensure flood elevations are not increased.
 - Wetland Delineation
 - Wetland Permitting and Mitigation Approval
 - o Alternate #1 \$9,900
 - o Alternate #2 \$12,600
 - Construction could occur in the summer of 2021



Project Costs ECRT Alignment #1 & #2

ESTIMATED PROJECT COSTS		
ECRT CONNECTIONS		
	East Cannon River Trail Alignment 1	East Cannon River Trail Alignment 2
Street	\$118,749	\$93,961
Storm Sewer	\$8,200	\$109,100
Sanitary Sewer	\$0	\$0
Watermain	\$0	\$0
Construction Subtotal	\$126,949	\$203,061
1% Art	\$1,269	\$2,031
Construction Contingency (15 %)	\$19,233	\$30,764
Total Construction	\$147,451	\$235,855
Permanent Easement	\$41,100	\$21,300
Temporary Easement	\$8,250	\$4,575
Wetland Mitigation	\$9,900	\$12,600
Project Subtotal	\$206,701	\$274,330
Overhead (50%)	\$103,351	\$137,165
Total Project Costs	\$310,052	\$411,496



Project Funding

The Project will be funded through a combination of the following sources:

- Bonding (Abatement Bonds)
- Storm Fund



Project Funding ECRT Alignment #1 & #2

ESTIMATED TOTAL PROJECT FUNDING			
ECRT CONNECTIONS			
	East Cannon River Trail Alignment 1	East Cannon River Trail Alignment 2	
Bonding (Abatement Bonds)	\$290,025	\$190,408	
Storm Fund	\$20,027	\$221,087	
Total Project Costs	\$310,052	\$411,496	



Project Process

Oct 20, 2020 - Authorize Preparation of Plans and Specifications

• Jan – July 2021 - Easement Acquisition

• June 15, 2021 - Approve Plans and Order Advertisement for Bids

• July 15, 2021 - Bid Opening

• Aug 10, 2021 - Accept Bids & Award Contract

• Sept to Nov 2021 - Construction

• June 2022 - Accept Improvements & Authorize Final Payment



Questions?



Action Tonight

Approve Resolution 2020-xxx Ordering Preparation of Plans and Specification for Honeylocust Dr. ECRT Connection